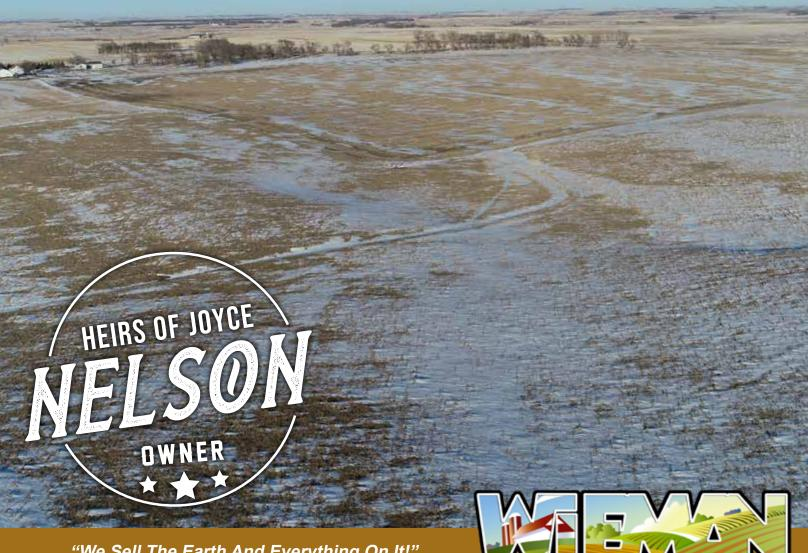
139.78 ACRES McCOOK COUNTY LAND 1997 RANCH STYLE HOME

- WEDNESDAY, MARCH 3RD AT 10:30AM

Real estate to be offered at auction at the Montrose Legion in Montrose, SD



"We Sell The Earth And Everything On It!" 800.251.3111 | Marion, SD | WiemanAuction.com Wieman Land & Auction Inc., 44628 SD HWY 44, Marion SD 57043



139.78 ACRES RICHLAND TOWNSHIP, McCOOK COUNTY LAND OFFERED IN 3-TRACTS 17.85 ACRES WITH 1997 RANCH STYLE HOME – 121.93 ACRES OF FARMLAND & PASTURE OR THE ENTIRE UNIT

WEDNESDAY MARCH 3RD 10:30 A.M.

It is our privilege to offer this well-balanced tract of land that truly offers something for every type of land buyer located in the tightly held Richland Township of McCook County. Mark your calendar for open house dates and come take a look at all the potential and possibilities this property offers.

TRACT ONE: 17.85 ACRES Commonly known as 44657 252ND St. Montrose, SD

LEGAL: Tract 1 of Nelson Add. in the NE ¼ of Section 14, 103-54 McCook County, South Dakota. (subject to survey plat being recorded)

LOCATION: From Montrose, SD go 4-miles west on Hwy. 38 turn north 1-mile on 447th Ave, then west 3/8 mile on 252nd St south side of the road

- 17.85 acres all in pasture with several established shade trees, Kingbrook Rural Water
- 1997 Ranch Style 6-bedroom home with a total of 2496 sq ft on the main and basement level. Large 32 X 32 attached double garage
- Blueprint of the home and additional information can be found in the buyers packet.
- Home is being sold in AS-IS Condition. If sold separate seller at their expense will have the property surveyed and platted prior to closing.

TO INSPECT THE HOME AND LAND: Open houses will be held on Wed. & Friday Feb. 10th & 12th from 3:00 to 6:00 p.m. and on Monday & Wed. February 22nd & 24th from 3:00 to 6:00 p.m. Private showings and buyer packets can be setup and mailed out by calling the auctioneers at 800-251-3111. You may inspect the land at your convenience. Drone video footage of the land and pictures of the home are available at www.wiemanauction.com

TRACT TWO: 121.93 ACRES

LEGAL: Tract 2 of Nelson Add. in the NE ¼ of Section 14, 103-54 McCook County, South Dakota. (subject to survey plat being recorded)

LOCATION: From Montrose go 4-miles west on Hwy. 38 turn north ½ mile west side of the road or directly south of Tract 1

- Currently has 67.62 acres tillable with 57.5 acres in pasture and the balance in road right of way. 42 acres of the pasture has past production history.
- Soil Production rating of 77.6. Predominant soils Hand loam, Crossplain clay loam, Clarno-Ethan-Bonilla and others.
- New buyer able to farm or lease out for the 2021 growing season. Base & Yield info, wetland map and other pertinent info found in buyers packet
- IF sold separate seller at their expense will have the property surveyed and platted.
- With some work this tract could be nearly 100% tillable. Come take a look!

TRACT THREE: 139.78 ACRES COMBINATION OF TRACTS 1 & 2

LEGAL: The NE ¼ except Tract 1 of Nelson Addition in Section 14, 103-54 McCook County, South Dakota.

- If sold as one unit only survey to be recorded is for the other building site located in the NW corner.
- Annual taxes are \$4,884.50. If you are looking for a farm headquarters or a large improved acreage opportunities such as this one are rare.

TERMS: Cash sale with 15% (non-refundable) down payment auction day on all tracts and the balance on or before April 20th 2021. Warranty Deed to be granted with the cost of title insurance split 50-50 between buyer and seller. Sellers to pay all 2020 taxes due in 2021. New buyer's will pay all of the 2021 taxes due in 2022. Sold subject to owners approval and all easements restrictions of record if any. Remember auction held indoors at the Montrose Legion.

HEIRS OF JOYCE NELSON - OWNER

Wieman Land & Auction Co. Inc. Marion, SD 800-251-3111 wiemanauction.com

Gerlach Law Office Closing Attorney 605-425-2911

HEIRS OF JOYCE NELSON LAND AUCTION ADDITIONAL INFORMATION

The home was moved to location in 1997 and started as a SD governor's home. An attached 32 X 32 two stall garage was added with basement access from the garage. The garage offers a floor drain, and attic storage. The home has a wood basement and has not had any water penetration problems that the family is aware of. Several years later a large 20 X 24 addition was added to the rear of the home. At present there is 6 bedrooms in the home with the master bedroom in the basement. Please see blueprint for layout and room sizes. Garage is insulated and has (2) 8 X 10 insulated OH doors w/openers. Home has vinyl siding on the exterior and steel roof.

UTILIITIES:

KINGBROOK RURAL WATER supplies the home. Recently a new meter pit and shut-off were installed on the SW side of the home.

SOUTHEAST ELECTRIC for power

500 gal Propane Tank is owned and will transfer with the property. Home has a forced air LP gas furnace and heat pump/central air unit.

Appliances in the garage will also transfer with the property. They include a GE 2-door white refridgerator, GE gas range black in color, older Whirlpool electric dryer, and Whirlpool washer. Other personal property includes an SSI surround sound system in the living room and wood storage cabinets

in the garage. No dishwasher is included in the sale.







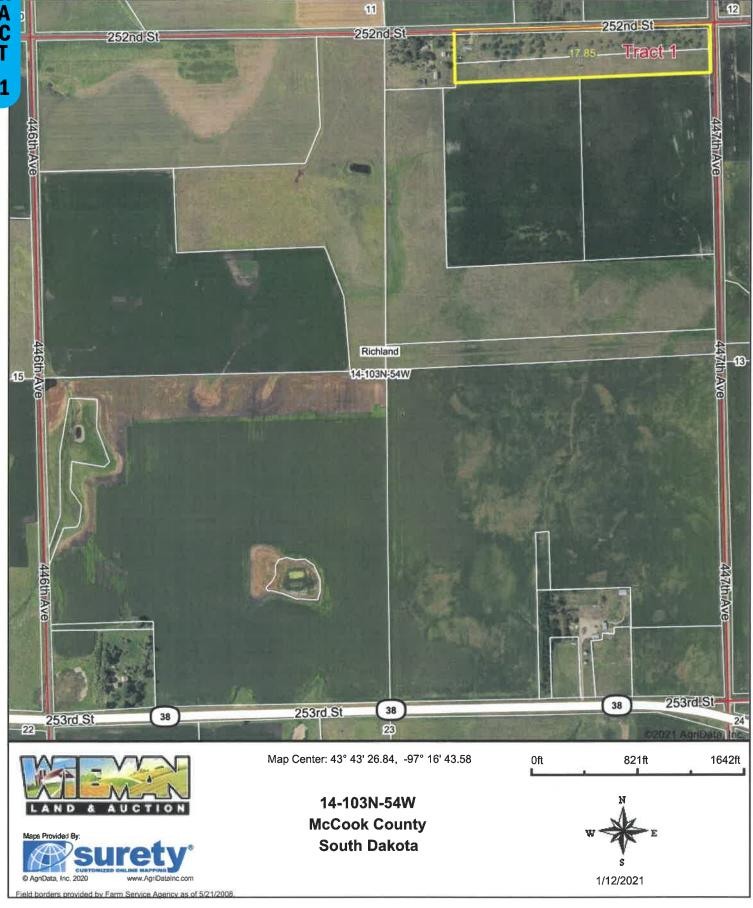


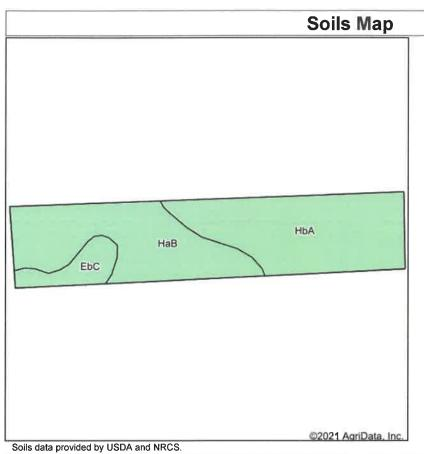






Aerial Map







State: **South Dakota** County: **McCook** Location: 14-103N-54W Township: Richland

Acres: 17.85 1/12/2021 Date:



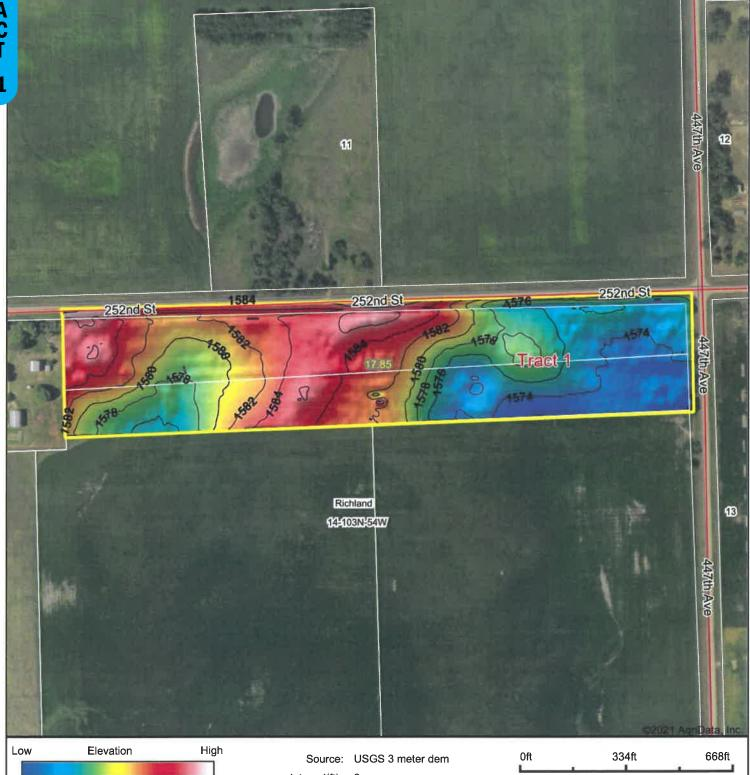




Area S	ymbol: SD087, Soil Area Version: 22					
Code	Soil Description	Acres	Percent of field	Non-Irr Class *c	Productivity Index	
HbA	Hand-Bonilla loams, 0 to 3 percent slopes	8.65	48.5%	llc	85	
HaB	Hand loam, 2 to 6 percent slopes	7.63	42.7%	lle	81	
EbC	Clarno-Ethan-Bonilla loams, 2 to 9 percent slopes	1.57	8.8%	IIIe	69	
	Weighted Average					

^{*}c: Using Capabilities Class Dominant Condition Aggregation Method

Topography Hillshade



Maps Provided By

SUIFETY

© AgriData, Inc. 2020

www.AgriDatalro.com

Field borders provided by Farm Service Agency as of 5/21/2008

Interval(ft): 2

Min: 1,571.8

Max: 1,588.6

Range: 16.8

Average: 1,579.5

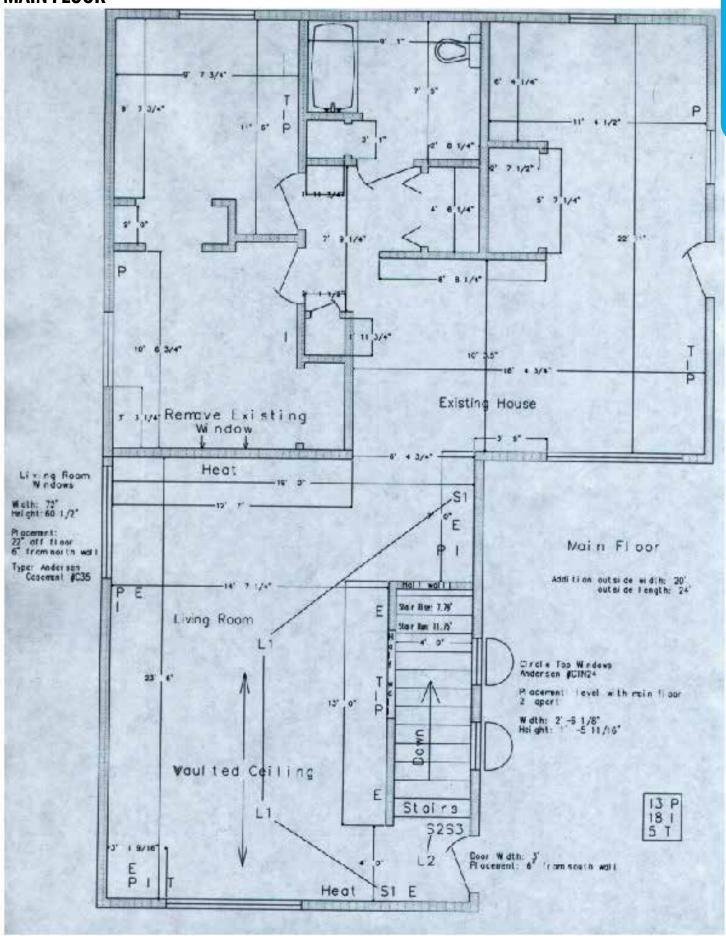
Standard Deviation: 4.27 ft

W **

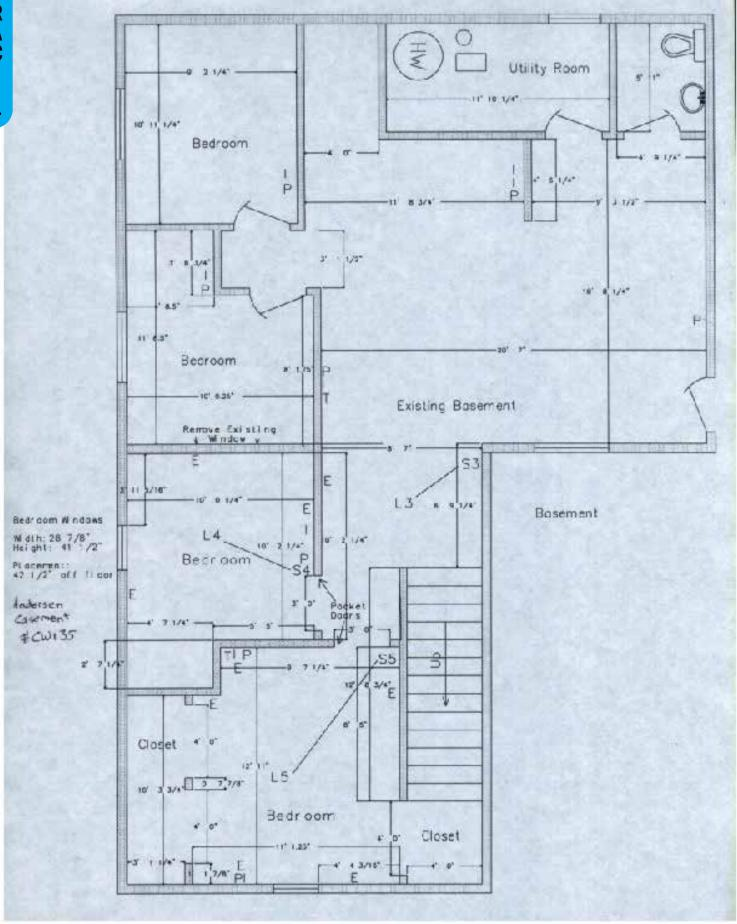
14-103N-54W McCook County South Dakota

map center:43° 43' 26.84, -97° 16' 43.58

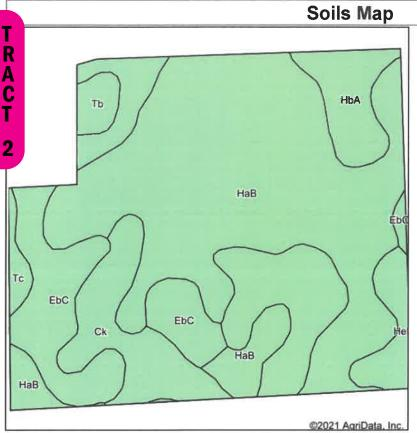
MAIN FLOOR

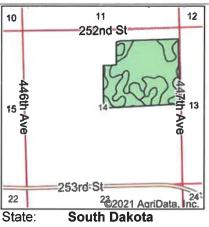


BASEMENT



TRACT





State: South Dakota
County: McCook
Location: 14-103N-54W
Township: Richland

Acres: **121.93**Date: **1/13/2021**





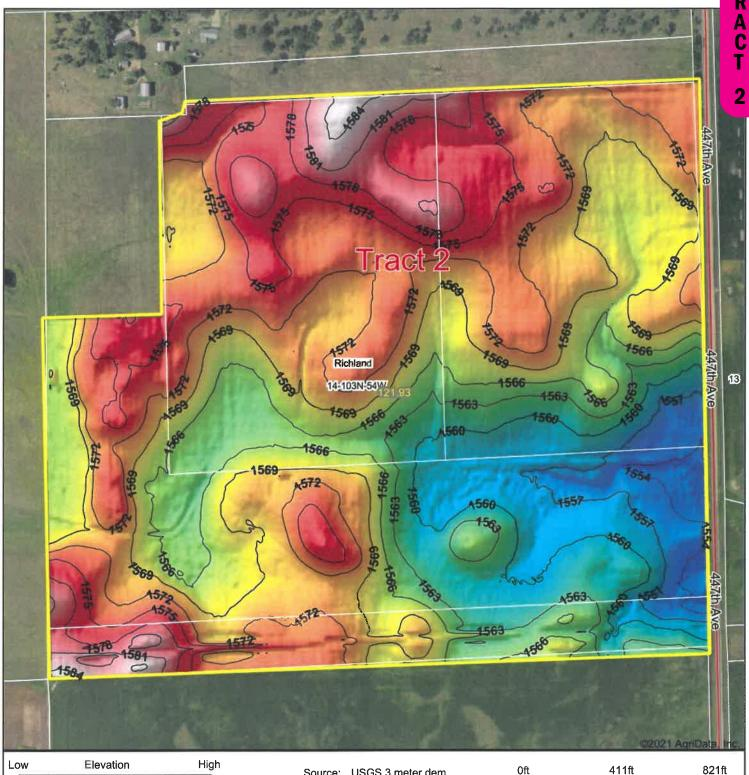


Soils data provided by USDA and NRCS.

Area S	ymbol: SD087, Soil Area Version: 22			,		
Code	Soil Description	Acres	Percent of field	Non-irr Class *c	Productivity Index	
HaB	Hand loam, 2 to 6 percent slopes	64.93	53.3%	lle	81	
Ck	Crossplain clay loam	22.05	18.1%	llw	77	
EbC	Clarno-Ethan-Bonilla loams, 2 to 9 percent slopes	20.26	16.6%	Ille	69	
HbA	Hand-Bonilla loams, 0 to 3 percent slopes	6.69	5.5%	llc	85	
HeB	Hand-Ethan loams, 3 to 6 percent slopes	4.37	3.6%	lle	76	
Tb	Tetonka silt loam, 0 to 1 percent slopes	2.15	1.8%	IVw	56	
Тс	Tetonka-Canisteo complex	1.48	1.2%	IVw	58	
	Weighted Average					

^{*}c: Using Capabilities Class Dominant Condition Aggregation Method

Topography Hillshade





Source: USGS 3 meter dem

6.53 ft

Interval(ft):

Min: 1,551.6 Max: 1,585.2 Range: 33.6

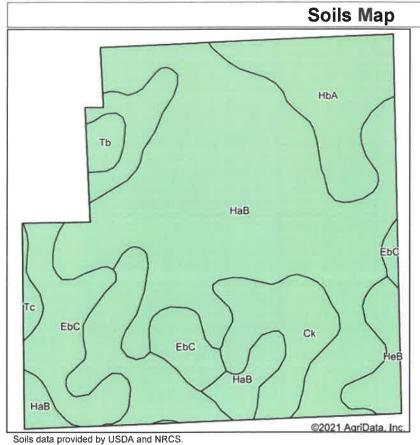
Average: 1,568.9 Standard Deviation:

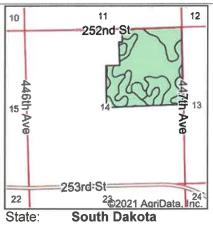
14-103N-54W **McCook County South Dakota**

map center:43° 43' 26.84, -97° 16' 43.58

Aerial Map







State: South Dakota
County: McCook
Location: 14-103N-54W
Township: Richland
Acres: 139.78

Date: 1/12/2021



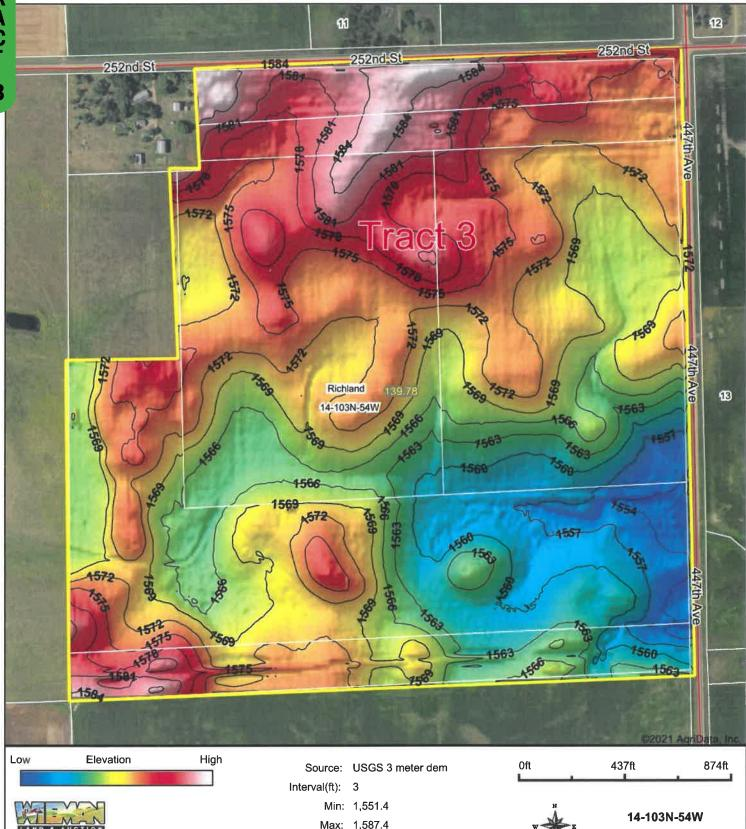




	· · · · · · · · · · · · · · · · · · ·					
Area S	ymbol: SD087, Soil Area Version: 22					
Code	Soil Description	Acres	Percent of field	Non-Irr Class *c	Productivity Index	
HaB	Hand loam, 2 to 6 percent slopes	72.56	51.9%	lle	81	
Ck	Crossplain clay loam	22.12	15.8%	llw	77	
EbC	Clarno-Ethan-Bonilla loams, 2 to 9 percent slopes	21.38	15.3%	Ille	69	
HbA	Hand-Bonilla loams, 0 to 3 percent slopes	15.69	11.2%	llc	85	
HeB	Hand-Ethan loams, 3 to 6 percent slopes	4.81	3.4%	lle	76	
Tb	Tetonka silt loam, 0 to 1 percent slopes	2.03	1.5%	IVw	56	
Тс	Tetonka-Canisteo complex	1.19	0.9%	IVw	58	
	Weighted Average					

^{*}c: Using Capabilities Class Dominant Condition Aggregation Method

Topography Hillshade



Min: 1,551.4 Max: 1,587.4 Range: 36.0 Average: 1,570.2

Standard Deviation: 7.19 ft

W E

14-103N-54W McCook County South Dakota

map center:43° 43' 26.84, -97° 16' 43.58

SOUTH DAKOTA MCCOOK

Form: FSA-156EZ

USDA United States Department of Agriculture Farm Service Agency

Abbreviated 156 Farm Record

FARM: 2277

Prepared: 1/5/21 9:56 AM

Crop Year: 2021

Operator Name : KURT JOSEPH STIEFVATER

Farms Associated with Operator:

See Page 2 for non-discriminatory Statements.

CRP Contract Number(s) : None
Recon ID : None
Transferred From : None
ARCPLC G/I/F Eligibility : Eligible

				Farm Land	Data				
Farmland	Cropland	DCP Cropland	WBP	WRP	CRP	GRP	Sugarcane	Farm Status	Number Of Tracts
149.09	123.76	123.76	0.00	0.00	0.00	0.00	0.00	Active	1
State Conservation	Other Conservation	Effective DCP Cropland	Double	Cropped	MPL	Acre Election	EWP	DCP Ag.Rel. Activity	Broken From Native Sod
0.00	0.00	123.76	0.	.00	0.00		0.00	0.00	0.00

	Crop Election Choice	
ARC Individual	ARC County	Price Loss Coverage
None	CORN, SOYBN	None

DCP Crop Data							
Crop Name	Base Acres	CCC-505 CRP Reduction Acres	PLC Yield	HIP			
Corn	33.90	0.00	123				
Soybeans	33.90	0.00	38				

TOTAL 67.80 0.00

NOTES

Tract Number : 1548

Description : 16 NE 14 103 54

FSA Physical Location : SOUTH DAKOTA/MCCOOK

ANSI Physical Location : SOUTH DAKOTA/MCCOOK

BIA Unit Range Number :

HEL Status : NHEL: No agricultural commodity planted on undetermined fields

Wetland Status : Tract contains a wetland or farmed wetland

WL Violations : None

Owners : DONNA FINK, DORIS PETERSON, BARBARA COMES, BETTY ANDREAS, SANDRA KOCH, TROY DOUGLAS FREDRICK

NELSON ESTATE

Other Producers : None
Recon ID : None

			Tract Land Da	ta			
Farm Land	Cropland	DCP Cropland	WBP	WRP	CRP	GRP	Sugarcane
149.09	123.76	123.76	0.00	0.00	0.00	0.00	0.00
State Conservation	Other Conservation	Effective DCP Cropland	Double Cropped	MPL	EWP	DCP Ag. Rel Activity	Broken From Native Sod
0.00	0.00	123.76	0.00	0.00	0.00	0.00	0.00

SOUTH DAKOTA MCCOOK

Form: FSA-156EZ



FARM: 2277

Prepared: 1/5/21 9:56 AM

Crop Year: 2021

Abbreviated 156 Farm Record

DCP Crop Data

Tract 1548 Continued ...

Crop Name	Base Acres	CCC-505 CRP Reduction Acres	PLC Yield
Corn	33.90	0.00	123
Soybeans	33.90	0.00	38

TOTAL 67.80 0.00

NOTES

In accordance with Federal civil rights law and U.S. Department of Agriculture (USDA) civil rights regulations and policies, the USDA, its Agencies, offices, and employees, and institutions participating in or administering USDA programs are prohibited from discriminating based on race, color, national origin, religion, sex, gender identity (including gender expression), sexual orientation, disability, age, marital status, family/parental status, income derived from a public assistance program, political beliefs, or reprisal or retaliation for prior civil rights activity, in any program or activity conducted or funded by USDA (not all bases apply to all programs). Remedies and complaint filling deadlines vary by program or incident.

Persons with disabilities who require alternative means of communication for program information (e.g., Braille, large print, audiotape, American Sign Language, etc.) should contact the responsible Agency or USDA's TARGET Center at (202) 720-2600 (voice and TTY) or contact USDA through the Federal Relay Service at (800) 877-8339. Additionally, program information may be made available in languages other than English.

To file a program discrimination complaint, complete the USDA Program Discrimination Complaint Form, AD-3027, found online at https://www.ascr.usda.gov/complaint-filing_cust.html and at any USDA office or write a letter addressed to USDA and provide in the letter all of the information requested in the form. To request a copy of the complaint form, call (866) 632-9992. Submit your completed form or letter to USDA by: (1) mail: U.S. Department of Agriculture Office of the Assistant Secretary for Civil Rights 1400 Independence Avenue, SW Washington, D.C. 20250-9410; (2) fax: (202) 690-7442; or (3) e-mail: program.intake@usda.gov. USDA is an equal opportunity provider, employer, and lender.



McCook County, South Dakota



Common Land Unit

Tract Boundary

PLSS

Cropland

Wetland Determination Identifiers

2021 Program Year
Map Created December 30, 2020

Farm **2277**

Restricted Use

Limited Restrictions

Exempt from Conservation Compliance Provisions

14 -103N -54W

United States Department of Agriculture (USDA) Farm Service Agency (FSA) maps are for FSA Program administration only. This map does not represent a legal survey or reflect actual ownership; rather it depicts the information provided directly from the producer and/or National Agricultural Imagery Program (NAIP) imagery. The producer accepts the data 'as is' and assumes all risks associated with its use. USDA-FSA assumes no responsibility for actual or consequential damage incurred as a result of any user's reliance on this data outside FSA Programs. Wetland identifiers do not represent the size, shape, or specific determination of the area. Refer to your original determination (CPA-026 and attached maps) for exact boundaries and determinations or contact USDA Natural Resources Conservation Service (NRCS).

MAP NOT TO SCALE THIS IS NOT AN OFFICIAL WETLAND MAP

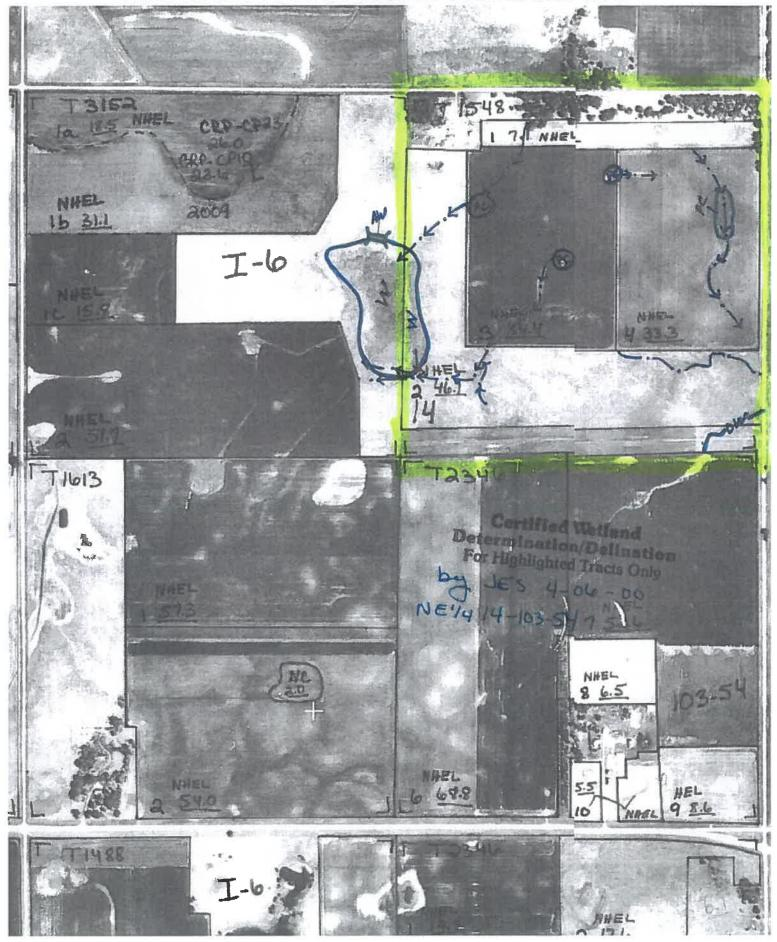
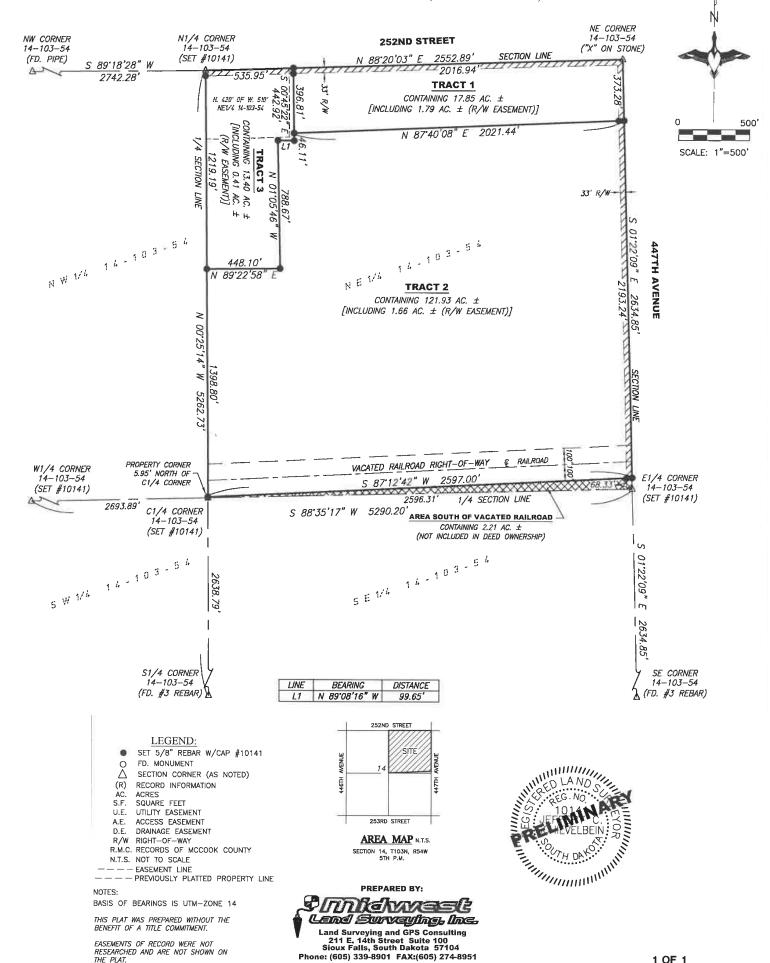
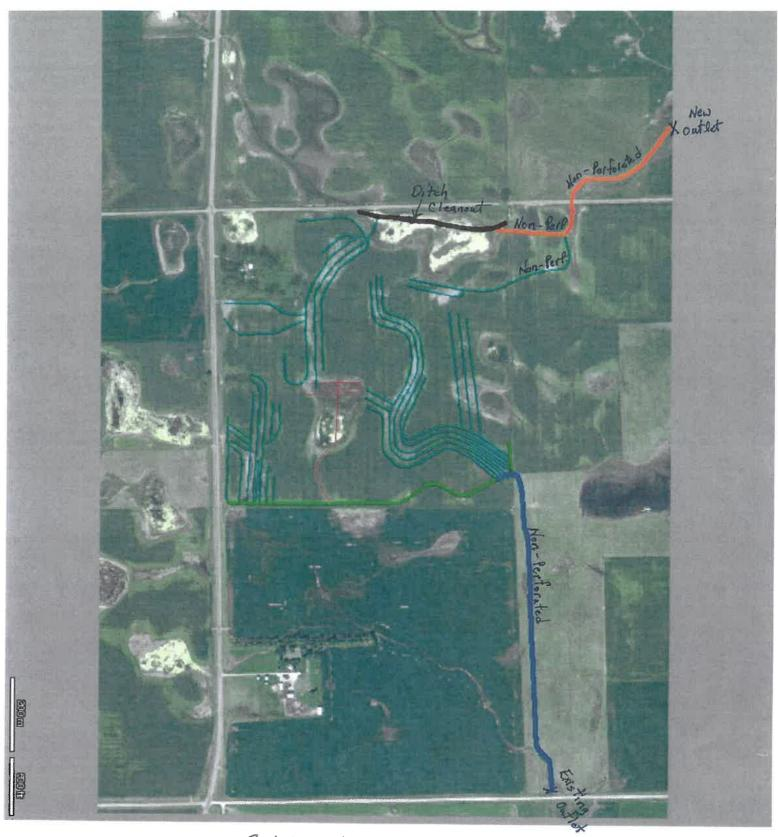


EXHIBIT - TRACTS 1, 2 AND 3

IN THE NORTHEAST QUARTER OF SECTION 14, TOWNSHIP 103 NORTH. RANGE 54 WEST OF THE 5TH PRINCIPAL MERIDIAN, MCCOOK COUNTY, SOUTH DAKOTA.



RESEARCHED AND ARE NOT SHOWN ON THE PLAT.



Red is new



Dakota Tiling Installation Map Richalnd 14 SW



Thank you for your business!!













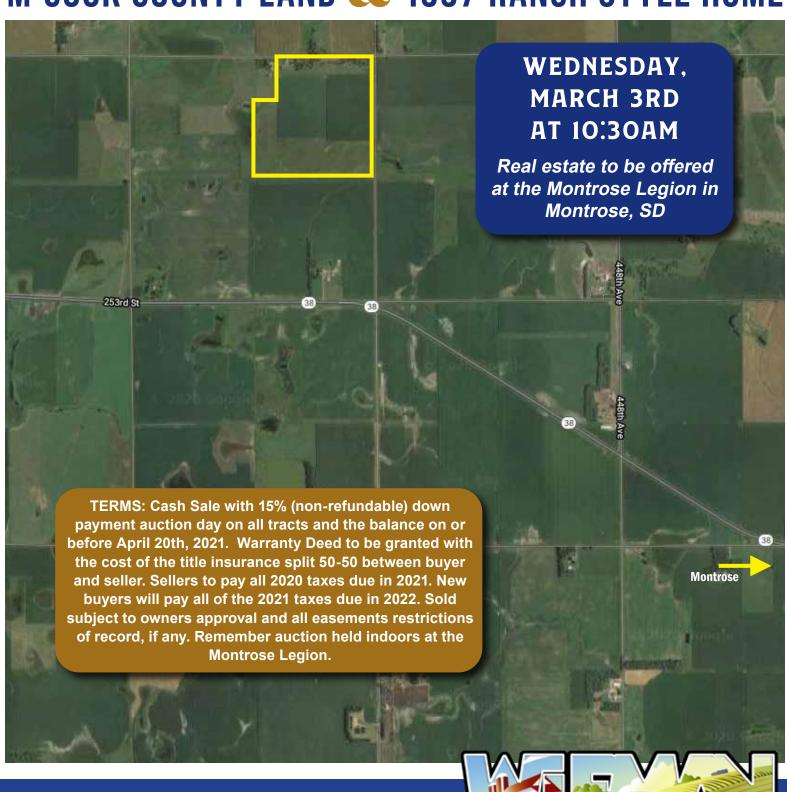




NOTES

139.78 ACRES

M°COOK COUNTY LAND & 1997 RANCH STYLE HOME



AUCTI

&

"We Sell The Earth And Everything On It!"
800.251.3111 | Marion, SD | WiemanAuction.com
Wieman Land & Auction Inc., 44628 SD HWY 44, Marion SD 57043